



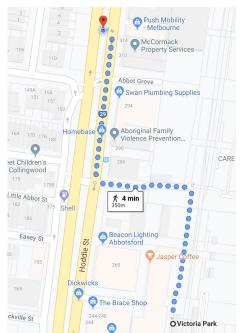
## HOW TO GET THERE

TRAIN | BUS | PARKING | DRIVING



### Victoria Park Train Station to Push Mobility

- Victoria Park train station is located 350m from Push
- The ramp down is a very steep!
- It's recommended to have a power assist to get up the ramp or someone to give you a push.









How to get there - Train Station Push Mobility



#### Bus to Push

- The bus stop to Push is 100m and just about a minute away from Push
- The bus stop is on the corner of Truro Street and Hoddle Street
- The journey is completely flat
- There are tactile pads for people with visual impairments along the way

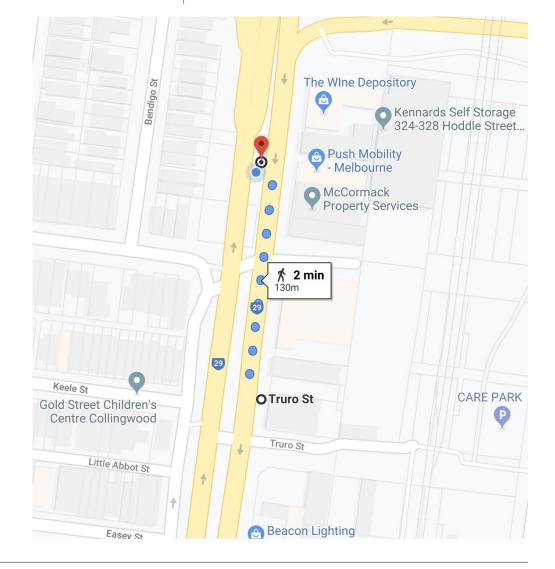
Please let us know if you would like to have someone meet you at the bus stop to help you get to us.

### Truro St Bus Stop

Buses

246 302 304 305 309 318

350 905 906 907 908



How to get there - Bus Station Push Mobility



#### Parking at Push Mobility

- In the laneway, to the left of our building, there are 2 x accessible car spaces
- There are three other parking space additionally along the laneway
- If these parks are all taken, the next best option is Victoria Park Oval located behind Push Mobility

#### Victoria Park Oval Car Parking

- Over the road from Victoria Park football oval there's a huge car park
- Type in Car Park Collingwood in Google or <u>click here</u>
- The car park is located 300m away and is a 4min push to Push
- This car park has free parking for wheelchair permit holders and you can park as long as you like
- Once you park there will be an underpass you will go through. This will take you down Truro Street
- Turn right onto Hoddle Street and Push Mobility will be 100m down on the right



Car Park Collingwood - https://goo.gl/maps/GqaLtymaeRCCsDgR7

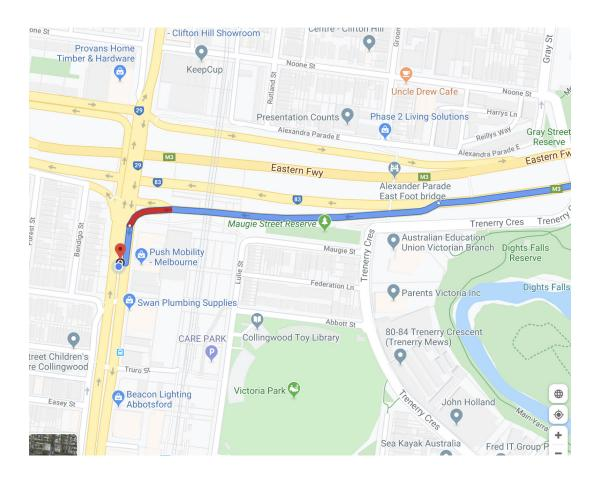
How to get there - Parking

Push Mobility



#### **Driving from West of Melbourne**

- If you're driving to Push Mobility from the west, such as St Kilda or Collingwood, Push will be on the opposite side of the road
- You will need to drive up to South Terrace and do a U-turn when you see DeMar Hardware & Timber
- Once you do a U-turn and cross the Eastern Freeway, Push Mobility will be directly on the left
- You will have to cross the bus lane to pull into Push
- Be mindful not to miss the entry to the Push laneway, or you will need to do another loop around!
- Use the laneway for parking



#### Driving from the Chandler / Eastern Freeway

- If you're coming along the Eastern freeway heading towards the CBD you will need to take the Hoddle Street exit
- · You will need to be in the far left lane
- As soon as you turn onto Hoddle street, Push will be immediately on the left
- If you miss the laneway you will need to do a big loop and go around again adding 5 min onto your journey

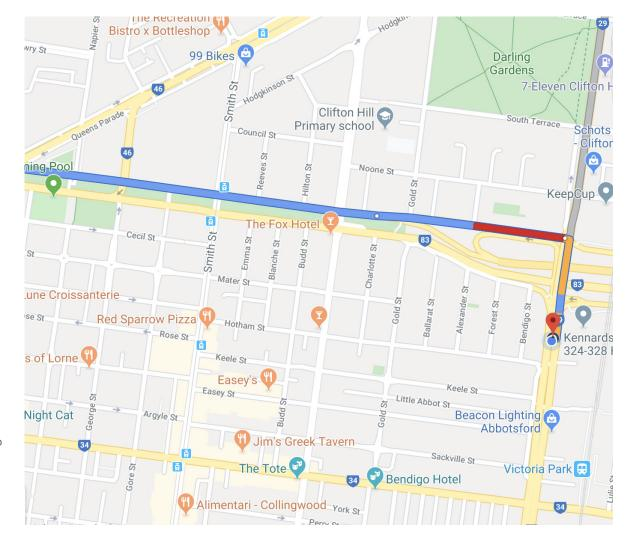
How to get there - Driving

Push Mobility



#### Driving from Alexandra Parade/ State Route 83

- Continue straight on Alexandra Parade and take the exit to Hoddle Street
- · Make sure you exit on the far left lane
- If you forget to turn into the left slip lane, you will enter onto the Chandler and will need to do a loop and go back
- Use the left lane to turn right onto Hoddle St staying in the far left lane
- Once you go over the Eastern Freeway, Push Mobility will be on the left



How to get there - Driving

Push Mobility

# **CONTACT US**

#### We'd love to hear from you

Push Mobility 316 Hoddle St Abbotsford VIC 3067

PH: 1300 721 328 E: info@pushmobility.com.au www.pushmobility.com.au www.facebook.com/pushmobility

