ICSE SEMESTER 1 EXAMINATION SPECIMEN QUESTION PAPER GEOGRAPHY

H.C.G. - **Paper** – 2

Maximum Marks: 40

Time allowed: One hour (inclusive of reading time)

ALL QUESTIONS ARE COMPULSORY.

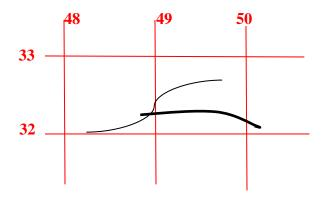
The marks intended for questions are given in brackets [].

Select the correct option for each of the following questions.

SECTION A (10 MARKS) TOPOGRAPHY

Question 1

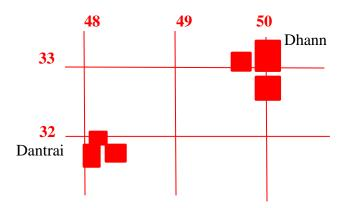
Refer to the images and answer the question that follow:



What does the black line in 4932 indicate?

- 1. Open Scrub.
- 2. Dry land.
- 3. Broken land.
- 4. Seasonal stream.

Refer to the images and answer the question that follow:



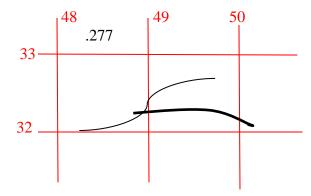
What is the direction of Dantrai from Dhann?

[1]

- 1. North east.
- 2. Northwest.
- 3. South East.
- 4. South west.

Question 3

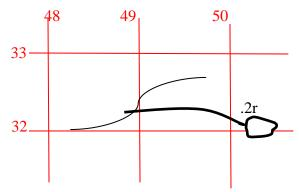
Refer to the images and answer the question that follow:



What is .277 in 4833?

- 1. Spot height of 277 m
- 2. Spot Height of 277 cm
- 3. Spot height of 277 mm.
- 4. Spot height of 277 km.

Refer to the images and answer the question that follow:



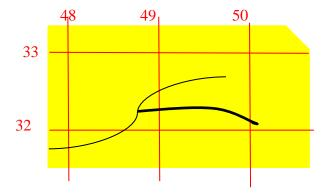
What does . 2r in 5032 indicate?

[1]

- 1. The relative height of the tank is 2m
- 2. The relative height of the tank is 2 cm.
- 3. The relative depth of the embankment is 2 m.
- 4. The relative depth of the embankment is 2cm.

Question 5

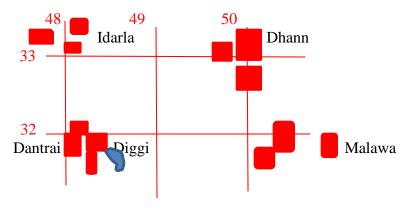
Refer to the images and answer the question that follow:



What is the main occupation of the people living in the area shown on the map extract?

- 1. Mining
- 2. Agriculture
- 3. Fishing
- 4. Sheep rearing

Refer to the images and answer the question that follow:



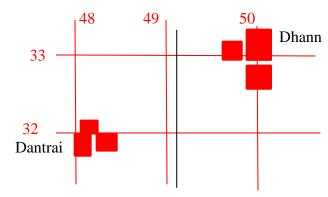
Which is the most important town in the above image?

[1]

- 1. Idarla.
- 2. Malawa.
- 3. Dantrai.
- 4. Dhann.

Question 7

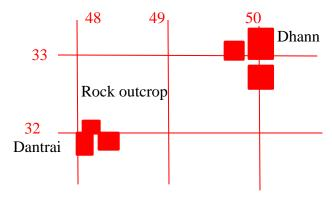
Refer to the images and answer the question that follow:



What is the black vertical line between 49 and 50 Easting?

- 1. A line of latitude.
- 2. A line of longitude.
- 3. An Easting.
- 4. A northing.

Refer to the images and answer the question that follow:

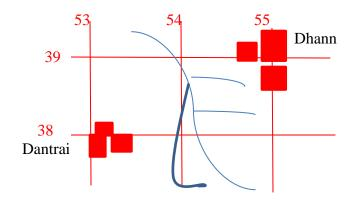


What is the four figure grid reference of rock outcrop?

- 1. 4832
- 2. 4933
- 3. 3248
- 4. 3349

Question 9

Refer to the images and answer the question that follow:

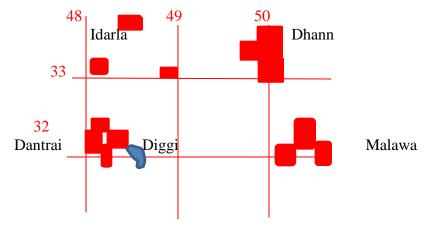


Which drainage pattern is seen in 5438?

[1]

- 1. Radial.
- 2. Trellised.
- 3. Intermittent.
- 4. Dendritic.

Refer to the images and answer the question that follow:



Name the settlement pattern in grid square 4833.

[1]

- 1. Nucleated.
- 2. Compact.
- 3. Scattered.
- 4. Isolated.

SECTION B (30 MARKS)

(Choose the correct answer.)

Question 11

Where are the various forest conservation methods that can be undertaken?

[1]

- 1. Afforestation and stopping indiscriminate felling of trees.
- 2. Large scale of deforestation and overgrazing.
- 3. Allowing animals to graze in farm land.
- 4. Maintaining records of forest areas.

Question 12

Name the type of climate experienced in India.

- 1. Tropical cyclonic type
- 2. Tropical Monsoon Type
- 3. Temperate Monsoon type.
- 4. Subtropical monsoon

4.

Which state in India is the first to experience the onset of the Monsoons and the last to see [1] it retreat. Andaman & Nicobar 1. 2. Kerala. 3. Maharashtra. 4. Tamil Nadu. **Question 14** Which of the following is good for Tea and Jute cultivation? [1] 1. Kalbaisakhi. 2. Loo. 3. Western Disturbance. 4. Monsoon showers. **Question 15** Which of the following factor is responsible for the rises in the temperature of mainland of [1] India in the month of March? 1. Southward migration of the sun from the equator. 2. Northward migration of the sun from the equator. 3. The pressure belts shift. The land breeze blows towards the sea 4. **Question 16** Why has Thar developed into a desert? [1] 1. It has no cloud cover. 2. It is near the sea. It is on the windward side of Western Ghats 3.

Aravalli is parallel to S.W. Monsoon wind

3.

4.

Give	reason	ns for the following.		
(a)	There is heavy rainfall in the Western coastal plains			
	1.	Presence of Aravali mountain range in Western India.		
	2.	The Eastern coastal plains have no intercepting barrier.		
	3.	Presence of Deccan Plateau.		
	4.	Presence of Western Ghats.		
(b)	In June, Bhopal is warmer than Kolkata			
	1.	Due to its continental location.		
	2.	Due to Kolkata's proximity to the sea.		
	3.	Bhopal is closer to the Tropic of Cancer.		
	4.	Himalayan hill station Darjeeling, is closer to Kolkata than it is to Bhopal.		
Ques	stion 1	8		
What	is the	main reason for the red colour of Red soil?	[1]	
1.	A	bundance of magnesium		
2.	A	Accumulated humus		
3.	Pı	Presence of ferric oxides		
4.	A	bundance of Phosphates		
Ques	stion 1	9		
Affor	restatio	on prevent soil erosion because:	[1]	
1.	It	It reduces pollution		
2.	It	protects the soil from being exposed.		

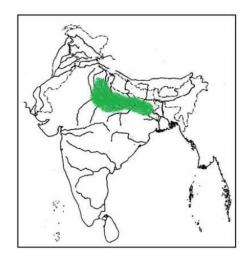
The roots of the trees bind the soil particles

Trees produce fruits

\sim	4 •	20
()11	estion	-20

Which of the following soil is most suitable for the cultivation of cotton & sugarcane? [1] 1. Laterite soil 2. Black soil 3. Red soil. 4. Alluvial Soil **Question 21** Which of the following factor is responsible for acidic nature of Laterite soil? [1] 1. As it is friable in nature. As it can retain moisture. 2. 3. As the bases leached down from the top soil. 4. All the above are correct. **Question 22** Name the process of removal of soluble mineral salts, especially the bases & silica from [1] horizon A or the top soil by percolating rain water. Pedogenesis 1. Leaching 2. 3. Lithification. 4. Conglomeration

Study the map and answer the following questions:



(a) Which soil is found in the shaded region?

[1]

- 1. Black soil
- 2. Alluvial soil
- 3. Red soil
- 4. Laterite soil
- (b) How is this type of soil formed?

[1]

- 1. Formed by the deposition of silt brought down by rivers.
- 2. Formed by weathering of alluvium.

Question 24

Which of the following features is not associated with Thorn and Scrub Forest?

- 1. Xerophyte or Drought resistant
- 2. Evergreen and Multilayered
- 3. Long roots going deep in the ground
- 4. Leaves turned into spines

What	is Social Forestry?	[1]
1.	The management and protection of forests and afforestation on barren lands with	
	the purpose of helping in the social development.	
2.	The practice of growing trees on Farm lands.	
3.	Growing trees by social workers	
4.	Forest used for social gathering.	
Ques	tion 26	
In wh	ich vegetation belt multiple layer of trees is found?	[1]
1.	Tropical Deciduous	
2.	Tropical Evergreen	
3.	Thorn and scrub forest	
4.	Tidal forest	
Ques	tion 27	
Why	are Sundarbans so called?	[1]
1.	The abundance of breathing roots.	
2.	A beautiful forest	
3.	The abundance of Sundari trees	
4.	Ban of cutting of trees	
Ques	tion 28	
What	is the other name of Littoral forests?	[1]
1.	Rain Forests	
2.	Monsoon forests	
3.	Tidal Forests	
4.	Scrub lands	

Question 29 What are the chief characteristics of monsoon forests? [1] 1. These regions receive a moderate rainfall 2. The trees shed their leaves in the dry season 3. The trees are found in pure stand. 4. All the above **Question 30** Which is the most advanced and efficient method of irrigation? [1] **Canal Irrigation** 1. 2. Well Irrigation 3. **Drip Irrigation** 4. Tank irrigation **Question 31** What is the meaning of irrigation is? [1] 1. The water received by rainfall 2. The man-made arrangements of supplying water to the fields The storage of rain water 3. Growing of crops 4. **Question 32** Which of the following is a type of canal found in India? [1]

Perennial Canal

Artificial Canal

Ground Canal

River Canal

1.

2.

3.

4.

Sprinkler irrigation is efficient but is still not a very commonly used method of irrigation [1] by the Indian farmers. Why? 1. There is no loss of water by seepage 2. It is an expensive method of irrigation 3. There is no loss of water by evaporation 4. Farmers are scared of getting wet **Question 34** Why do the inundation canals have limited use? [1] 1. They get water only when the rivers are in flood 2. They are taken out from a perennial river 3. They are constructed to store rain water 4. It occupies lot of space. **Question 35** Match the following: [4] (a) Khatri (i) Western Ghats (b) Johad (ii) Ladakh (c) Zing (iii) Western Himalayas (d) Surangam (iv) Central India 2. (ii) 3. (iii) (a) 1. (i) (iv) 4. (iii) (b) 1. 2. (ii) 3. (i) (iv) (c) 1. (i) 2. (ii) 3. (iii) (iv) (d) 1. (i) 2. (ii) 3. (iii) (iv)