

PROPERTY REPORT

273 5TH ST W
North Vancouver City BC
V7M 1J9
Canada

PID: 007-627-611

NOVEMBER 5, 2020



Shaun T. Carson eXp Realty 701 W. Georgia St, Vancouver, BC P: +1236-888-8898 shauntcarson@gmail.com http://www.shauntcarson.ca



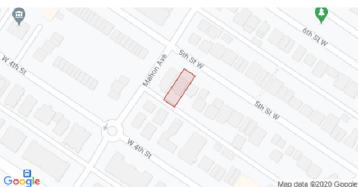
Google Views		



Shaun T. Carson eXp Realty 701 W. Georgia St, Vancouver, BC P: +1236-888-8898 shauntcarson@gmail.com http://www.shauntcarson.ca







273 5TH ST W North Vancouver City BC V7M 1J9

007-627-611 Legal Description LOT 2, BLOCK 124, PLAN VAP750, DISTRICT LOT PID 271, GROUP 1, NEW WESTMINSTER LAND DISTRICT Zoning RT-1, Two-Unit Residential 1 Community Plans(s) Residential Level 3, not in ALR Registered Owner Floor Area 2080 Sq Ft Max Elevation 49.80 m Year Built 1978 Transit Score 64 / Good Transit 7000 SQUARE 46.45 m 82 / Very Walkable Lot Size Min Elevation Bedrooms WalkScore FEET DUPLEX, NON-STRATA SIDE \$7,255.88 Bathrooms Dim ensions **Annual Taxes** Structure BY SIDE OR FRONT / BACK

ML		

	Status (Date)	DOM	LP/SP	Firm
R2244545	Expired 30/09/2019	575	\$2,699,000 / -	Royal LePage - Wolstencroft
R2189975	Terminated 02/03/2018	226	\$2,799,999 / -	Royal LePage Sussex
R2129850	Expired 09/03/2017	62	\$2,550,000 / -	Metro Edge Realty

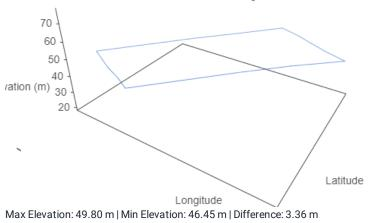
APPRECIATION

APPRECIATION				SCHOOLCAIC	HIVIENI	
	Date	(\$)	% Change		Elementary	Secondary
Assessment	2020	\$2,071,000	-15.47 %	Catchm ent	Queen Mary	Carson Graham
Sales History	23/06/2016	\$2,450,000	483.33 %	2017-18 F.I. Rating	5.2	4.8
	30/09/1998	\$420,000	52.73 %	2017-18 F.I. Rank	655/955	198/251
ASSESSMENT	30/11/1988	\$275,000		Special Notes	IB Program (PYP)	IB Program (MYP & DP); Artists for Kids Studio Art Academy 10 - 12
	2019	2020	% Change	DEVELORMENT	T APPLICATIONS	
Building	\$199,000	\$195,000	-2.01 %	DEVELOPMEN	I APPLICATIONS	
Land	\$2,162,000	\$1,876,000	-13.23 %	No records found for	this parcel	
Total	\$2,361,000	\$2,071,000	-12.28 %			

CCHOOL CATCUMENT

Property Boundary and Topography





Detailed Tax Report

Property Information

 Prop Address
 273 W 5TH ST
 Jurisdiction
 CITY OF NORTH VANCOUVER

Municipality CITY OF NORTH VANCOUVER Neighborhood LONSDALE WEST

AreaNORTH VANCOUVERSubAreaCodeVNVLLPropertyID007-627-611BoardCodeV

Property Tax Information

 TaxRoll Number
 124002000
 Gross Taxes
 \$7,255.88

 Tax Year
 2020
 Tax Amount Updated
 06/16/2020

More PIDS 007-627-611

PostalCode

More PIDS2

Legal Information										
PlanNum	Lot	Block	LotDist	LandDist	Section	Twnship	Range	Meridian		
VAP750	2	124	271	36						

Legal FullDescription

LOT 2, BLOCK 124, PLAN VAP750, DISTRICT LOT 271, GROUP 1, NEW WESTMINSTER LAND DISTRICT

Land	1 & E	Build	lina	П	ormat	ion

Width Depth
Lot Size 7000 SQUARE FEET Land Use

Actual Use DUPLEX, NON-STRATA SIDE BY SIDE OR

V7M 1J9

FRONT / BACK

\$195,000.00

Year Built 1978

BCA Description 1 STY DUPLEX - AFTER 1960 - MODERN STD Zoning

WaterConn

BCAData Update 04/09/2020

Supplementary Property Info

 BedRooms
 5
 Foundation
 BASEMENT

 Full Bath
 3
 Half Bath2

 Half Bath3
 1
 Stories
 1

 Pool Flg
 Carport
 0

 Garage S
 0
 Garage M
 0

Actual Totals

\$1,876,000.00

 Land
 Improvement
 Actual Total

 \$1,876,000.00
 \$195,000.00
 \$2,071,000.00

Mullicipal Taxable 100	lais			
Gross Land	Gross Improve	Exempt Land	Exempt Improve	Municipal Total
\$1,876,000.00	\$195,000.00	\$0.00	\$0.00	\$2,071,000.00
School Taxable Totals	;			
Gross LandSch	Gross ImproveSch	Exempt LandSch	Exempt ImproveSch	School Total

\$0.00

\$2,071,000.00

\$0.00

Sale Date	Sale Price	Document Num	SaleTransaction Type
6/23/2016	\$2,450,000.00	CA5284557	IMPROVED SINGLE PROPERTY
			TRANSACTION
9/30/1998	\$420,000.00	BM274288	IMPROVED SINGLE PROPERTY
			TRANSACTION
11/30/1988	\$275,000.00	GB137574	IMPROVED SINGLE PROPERTY
			TRANSACTION

Nearest Schools with Ranking

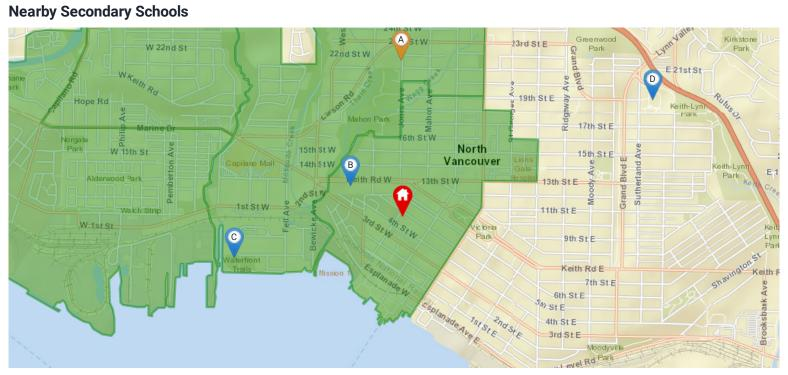
Nearby Elementary Schools



Elementary School Catchment: Queenmary -

School's Name	Grades Covered	2017-2018 Rating	5-year Average Rating	2017-2018 Rank	5-year Average Rank	City	Special Notes/Programs	Walking Time	Distance	Driving Time	Transit Time
A Queen Mary	K - 7	5.2	5.6	655/955	487/805	North Vancouver	IB Program (PYP)	5 mins	0.3 km	1 min	5 mins
B St Edmund's	K - 7	9.2	9	43/955	39/805	North Vancouver	Catholic Independent School	2 mins	0.1 km	1 min	2 mins
C Westview	K - 7	5.4	5.3	617/955	563/805	North Vancouver		18 mins	1.4 km	5 mins	18 mins
D Ridgeway	K - 7	5.8	5.9	512/955	429/805	North Vancouver		25 mins	1.8 km	5 mins	25 mins
E Larson	K - 7	6.3	6.1	396/955	385/805	North Vancouver	French Immersion	33 mins	2.4 km	7 mins	19 mins
F Holy Trinity	K - 7	7.7	8.9	134/955	47/805	North Vancouver	Catholic Independent School	38 mins	2.6 km	7 mins	21 mins

Nearby Secondary Schools



Subject Property

Catchment School

Other Schools

Secondary School Catchment: Carson Graham -

School's Name	Grades Covered	2017-2018 Rating	5-year Average Rating	2017- 2018 Rank	5-year Average Rank	City	Special Notes/Programs	Walking Time	Distance	Driving Time	Transit Time
A Carson Graham	8 - 12	4.8	4.8	198/251	201/246	North Vancouver	IB Program (MYP & DP); Artists for Kids Studio Art Academy 10 - 12	19 mins	1.4 km	4 mins	19 mins
B St Thomas Aquinas	8 - 12	6.3	8	106/251	24/246	North Vancouver	Catholic Independent School; AP Program	8 mins	0.7 km	3 mins	8 mins
C Bodwell Academy	8 - 12	n/a	n/a	n/a	n/a	North Vancouver	Private Boarding School; AP Program	23 mins	1.8 km	5 mins	23 mins
D Sutherland	8 - 12	6	5.3	130/251	174/246	North Vancouver	Field Hockey Academy 8 - 12; Volleyball Academy	41 mins	2.9 km	8 mins	18 mins
E Andre Piolat	K - 12		7.5	n/a	n/a	North Vancouver		40 mins	2.7 km	8 mins	26 mins
F Mountainside	8 - 12	n/a	n/a	n/a	n/a	North Vancouver		42 mins	2.9 km	9 mins	30 mins

273 5TH ST W North Vancouver City, V7M 1J9



Very Walkable

Most errands can be accomplished on foot



Good Transit

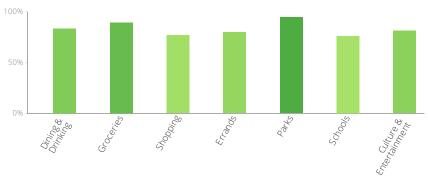
Many nearby public transportation options



Very Bikeable

Biking is convenient for most trips

The Walk Score here is 82 out of 100 based on these categories. View a map of what's nearby.



Get scores for your address