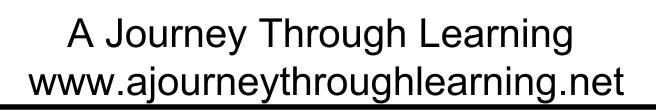


History in 12 Weeks

1492-1840

Columbus to the Industrial Revolution





Thank you for purchasing from **A Journey Through Learning.** We hope that you enjoy our new History in 12 Weeks activity book. The activity book is perfect to use as a quick, to the point study of history, but LOADED with fun activities! First, take the time to just browse through the pages to familiarize yourself with the layout. In this activity book, you will find many topics!

Each lesson will include:

Study Guide

Each of the topics has an information page to read to your child.

Activity Page

After the information page has been read, it is time to do the activity that is found right after the information page. Some of these activities are more for fun while others are more challenging. All of them will enrich your units understanding and knowledge of each topic.

Research and/or Report Sheet

Craft Page and/or Cooking Fun

Coloring Sheet

How Long Does it Take to Complete This Activity Book?

This activity book contains 12 weeks of study. This program is simple enough that it can easily be used with other programs to help cover the high points. Yet, it is detailed enough that it can also serve as a quick overview or as a half year history program. However, you can expand the study portion and make it last as long as you like! That's the beauty of homeschooling! Do it YOUR way!

What's covered each week?

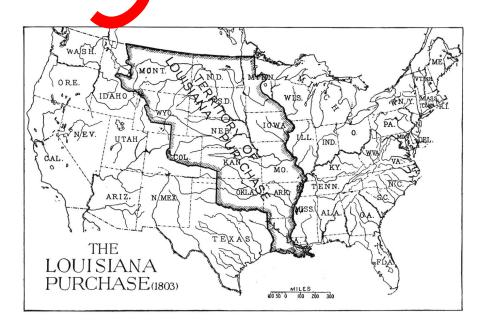


Louisiana Purchase

The United States has not always been as big as it is now. When the Pilgrims first arrived, they settled along the east coast. As time passed, more people ventured farther and farther west. The Northwest Territory (now the states of Ohio, Indiana, Illinois, Michigan, and Wisconsin) was settled by families wanting to farm the land. The young United States government wanted more land.

Up to this point, the Louisiana Territory was owned by France. Thomas Jefferson, the third president of the United States, negotiated the purchase of this territory with Napoleon Bonaparte, the ruler of France. Napoleon needed the money. He agreed to sell all of the Louisiana Tendory to the United States for 15 million dollars. It was a bargain! The whole 828,000 square miles became American territory in 1803. The Louisiana territory extended from the Mississippi River in the east to the Rocky Mountains in the west, and from the Gulf of Mexico in the south to the border with Canada in the north.

This vast territory was not completely explored. Many areas had never been visited by the white man. The United States government needed to send explorers to scout the land area tring back a report. President Jefferson chose his private secretary, Merivether newis, to be the leader of the expedition. Lewis, in turn, chose William Cark as his co-leader. Together, they commanded one of the most am zing expeditions in U.S. history.



Meriwether Lewis

Meriwether Lewis was born August 18, 1774 in Virginia. His family had a great tradition of military heroes. His father, William Lewis, had served in the Continental Army. His mother, Lucy Meriwether, knew a lot about herbs and plants. She passed that love of plants to her son. Lewis' father died in 1779. Lucy married Captain John Marks in 1780 and the family moved from Virginia to Georgia.

In 1794, young Lewis joined the army. During his time in the army, he met and became friends with William Clark. In 1780, Meriwether Lewis became a captain in the United States Army.

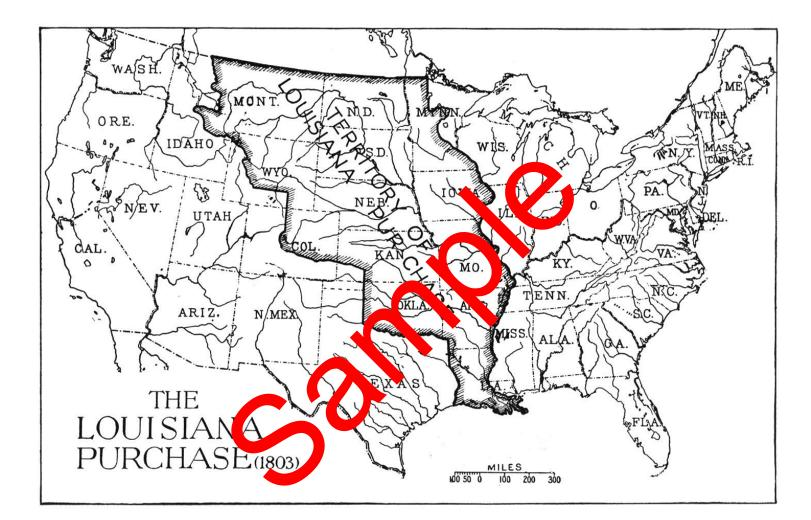
When Thomas Jefferson became president, he asked Lewis to be his private secretary. Jefferson was interested in exploring the American continent. In preparation, he sent Lewis to study different areas such as botany and nation history with leading scientists. After the Louis man Aurolase, the expedition became a reality. Lewis was put in charge of sciencing the members of the expedition. The expedition took place from 1604 to 1865.

All through the expedition Lewis wrote as happensions. He collected examples of animals and plants to bring back. Jener on named Meriwether Lewis Governor of Louisiana and, in 1809, when he way on he way to visit Jefferson, Lewis died.

W Ham Clark

William Clark was the of tenchildren. He was born in Virginia on August 1, 1770. The family moved to Kentucky in 1784. William joined the Kentucky Militia and later the Army. During his time in the army, Clark learned many skills that later served him well. He was a good leader and was promoted to captain in 1795. One of the members of his company was Meriwether Clark. Both men became fast friends. After an illness in 1796, Clark retired from the army and returned to Kentucky to help with the family business.

When the expedition to the Louisiana Territory was formed, Lewis chose Clark as his co-leader. Clark brought to the expedition his outdoors skills and his ability to relate to the Indians. During the expedition, Clark was the cartographer or map maker. His maps, even though they had some mistakes, were a great resource.



Color the Louisiana Territory green.

What I Would Take on a Wilderness Journey

Craft- Week 6

Pretend you are going on a wilderness exploration trip. What do you think you would need? Draw the items on the bag. Meriwether Lewis Biography Book Report Report- Week 6

Title:
Author:
Date of Birth:
Date of Death:
This book was about:
From reading this book, I learned
<u> </u>
This person was famous or remembered for

William Clark Biography Book Report

Title:
Author:
Date of Birth:
Date of Death:
This book was about:
From reading this book, I learned
This person was famous or remembered for



The Louisiana Purchase